

AGENDA CITY OF ROCKLIN PLANNING COMMISSION DATE: 05/03/2016 TIME: 6:30 PM PLACE: Council Chambers, 3970 Rocklin Road www.rocklin.ca.us

CITIZENS ADDRESSING THE COMMISSION

Citizens may address the Planning Commission on any items on the agenda, when the item is considered. Citizens wishing to speak may request recognition from the presiding officer by raising his or her hand and stepping to the podium when requested to do so. An opportunity will be provided for citizens wishing to speak on non-agenda items to similarly request recognition and address the Planning Commission. Three to five-minute time limits may be placed on citizen comments.

All persons with electronic presentations for public meetings will be required to bring their own laptop or other form of standalone device that is HDMI or VGA compatible. It is further recommended that presenters arrive early to test their presentations. The City is not responsible for the compatibility or operation of non-city devices or the functionality of non-city presentations.

ACCOMMODATING THOSE INDIVIDUALS WITH SPECIAL NEEDS

In compliance with the Americans with Disabilities Act, the City of Rocklin encourages those with disabilities to participate fully in the public hearing process. If you have a special need in order to allow you to attend or participate in our public hearing process or programs, please contact our office at (916) 625-5160 well in advance of the public hearing or program you wish to attend so that we may make every reasonable effort to accommodate you.

WRITTEN MATERIAL INTRODUCED INTO THE RECORD

Any citizen wishing to introduce written material into the record at the hearing on any item is requested to provide a copy of the written material to the Planning Department prior to the hearing date so that the material may be distributed to the Planning Commission prior to the hearing.

COURT CHALLENGES AND APPEAL PERIOD

Court challenges to any public hearing items may be limited to only those issues which are raised at the public hearing described in the notice or in written correspondence delivered to the City at or prior to the public hearing. (Government Code Section 65009)

There is a 10-day appeal period for most Planning Commission decisions. However, a Planning Commission approval of a tentative parcel map has a 15-day appeal period. Appeals can be made by any interested party upon payment of the appropriate fee and submittal of the appeal request to the Rocklin City Clerk or the Planning Department, 3970 Rocklin Road, Rocklin.

FURTHER INFORMATION

Any person interested in an agenda item may contact the Planning Staff prior to the meeting date, at 3970 Rocklin Road, Rocklin, CA 95677 or by phoning (916) 625-5160 for further information.

Any writing related to an agenda item for the open session of this meeting distributed to the Planning Commission less than 72 hours before this meeting is available for inspection at the Community Development Department, 3970 Rocklin Road, First Floor, Rocklin, during normal business hours. These writings will also be available for review at the Planning Commission meeting in the public access binder located at the back table in the Council Chambers.

Agenda of 05/03/2016 Page 2

INTRODUCTION

- 1. Meeting Called to Order
- 2. Pledge of Allegiance
- 3. Roll Call
- 4. Minutes
 - a. April 19, 2016
- 5. Correspondence
- 6. Citizens Addressing the Commission on Non Agenda Items

CONSENT ITEMS

PUBLIC HEARINGS

7. STANFORD RANCH PARCEL 56 TIME EXTENSION TENTATIVE PARCEL MAP, DL2016-0002

This application is a request for approval of a one-year extension of time for the previously approved project: Stanford Ranch Parcel 56 (DL-2011-01) – A tentative parcel map to allow the subdivision of 9.24 \pm acres into 2 approximately equal lots. The proposed project site is generally located on the southeast corner of West Stanford Ranch Road and Sunset Blvd. The Assessor's Parcel Number is 017-081-025.

The project was previously found to be categorically exempt pursuant to the California Environmental Quality Act (CEQA) Guidelines through resolution PC-2012-03.

The property owner and applicant is 1400 Stanford Ranch Properties, LLC.

 Resolution of the Planning Commission of the City of Rocklin Approving a One-Year Time Extension For a Tentative Parcel Map, DL-2011-01, (PC-2012-04) Approving a Tentative Parcel Map (Stanford Ranch Parcel <u>56 / DL-20011-01</u>)

NON PUBLIC HEARINGS

8. SUNSET WEST LOT 2A APARTMENTS PAINT COLOR SUBSTANTIAL COMPLIANCE

A request for substantial compliance approval of paint colors for Sunset West Lot 2A Apartments. The Planning Commission requested the applicant return for final approval of paint colors for the project at the April 1, 2014 hearing at which the Commission conditionally approved a substantial compliance request to remove previously approved stone from the exterior of the buildings.

- 9. Reports and Discussion Items from Planning Commissioners
- 10. Reports from City Staff
- 11. Adjournment

CITY OF ROCKLIN MINUTES OF THE PLANNING COMMISSION MEETING

April 19, 2016 Rocklin Council Chambers Rocklin Administration Building 3970 Rocklin Road (www. rocklin.ca.us)

- 1. Meeting Called to Order at <u>6:34 p.m.</u>
- 2. Pledge of Allegiance was led by Commissioner <u>Broadway.</u>
- 3. Roll Call

Commissioner Martinez Commissioner Broadway, Vice Chairman Commissioner Sloan Commissioner McKenzie, Chairman - Excused Commissioner Whitmore - Excused

Others Present:

DeeAnne Gillick, Deputy City Attorney Bret Finning, Interim Planning Services Manager Marc Mondell, Director of Economic & Community Development Laura Webster, Director of Long Range Planning Dara Dungworth, Associate Planner Dave Palmer, City Engineer David Mohlenbrok, Mgr. Environmental Services Travis Jacobs, Assistant Planner Terry Stemple, Planning Commission Secretary

About 10 others

- 4. Minutes Minutes of March 15, 2016 were approved as submitted.
- 5. Correspondence None
- 6. Citizens Addressing the Commission on Non Agenda Items None

CONSENT ITEMS – None

PUBLIC HEARINGS

7. THIS PROJECT WAS CONTINUED AND RE-NOTICED IN RESPONSE TO A TECHNICAL ERROR TO ENSURE THAT THE PUBLIC HAD A FULL 20 DAYS TO REVIEW THE MITIGATED NEGATIVE DECLARATION AS REQUIRED BY LAW.

STANFORD RANCH CONGREGATE CARE FACILITIES DESIGN REVIEW, DR2015-0010

CONTINUED FROM MARCH 15, 2016

This application is a request for approval of a Design Review to allow the construction of four senior housing buildings, a total of approximately 116,850 square feet. The subject site is generally located approximately



Page 1 April 19, 2016 Packet P 550 feet westerly of the intersection of W. Stanford Ranch Road and Wildcat Boulevard. APN 017-081-067. The property is zoned Planned Development 20 dwelling units per acre (PD-20). The General Plan designation is High Density Residential (HDR).

Notice is hereby given that the City of Rocklin will consider adoption of a Mitigated Negative Declaration for the development project described above. The project site is not on any of the lists enumerated under Section 65962.5 of the Government Code related to hazardous wastes.

The applicant is Karenda MacDonald of Borges Architectural Group, Inc. The property owner is Stanford Ranch I, LLC.

Dara Dungworth, presented the staff report.

The Commission had questions for staff regarding:

- Is site part of RHNA requirements
- Parking Standard
- Parking Standards of other cities for this type facility

Applicant, Lane Borges, Borges Architecture, addressed the Commission. He gave a presentation outlining the project. He explained that the type of facility is called a Continuing Care Retirement Community (CCRC). He described each level of care that the facility would provide and provided informational numbers on how many of the residents actually drive a car and how that number factored into the parking numbers.

The Commission had questions for the applicant regarding:

- Parking enforcement plan
- Prohibiting storage in garages
- Location of parking for the assisted living level residents who do not have garages

The hearing was opened to the public for comment. There being none, the hearing was closed.

Commission Deliberation/Discussion:

Commissioner Sloan stated that he had exparte communications with the applicant. He feels the project is consistent with the general plan designation and zoning; parking in adequate and it meets the intent of the design guidelines. He supports the project.

Commissioner Martinez agreed with Commissioner Sloan's comments. He likes the architecture and supports the project.

Commissioner Broadway stated he had exparte communications with the applicant. He noted that he did visit the project site and feels the project is consistent with the general plan designation and zoning. Feels it is very well designed and supports the project.

On a motion by Commissioner <u>Sloan</u> and seconded by Commissioner <u>Martinez</u>, Resolution of the Planning Commission of the City of Rocklin Approving a Mitigated Negative Declaration of Environmental Impacts (Stanford Ranch Congregate Care Facility / (DR2015-0010)_was approved by the following vote:



AYES:Sloan, Martinez, BroadwayNOES:NoneABSENT:Whitmore, McKenzieABSTAIN:None

On a motion by Commissioner <u>Sloan</u> and seconded by Commissioner <u>Martinez</u>, Resolution of the Planning Commission of the City of Rocklin Approving a Design Review (Stanford Ranch Congregate Care Facility / (DR2015-0010) was approved by the following vote with amendments to the parking condition language as described below:

15. Special Conditions

- c. The facility operator shall maintain a "parking enforcement plan" in substantial compliance with Exhibit C and City Code (17.66.020) with following three revisions:
 - *i)* The first bullet under section 1. Project Design shall read "Adequate parking has been provided pursuant to the required parking approved through the Design Review for the facility."
 - *ii)* In the second bullet under 1. Project Design, delete the open and close parentheses after the word "enclosed."
 - iii) Section 2. Enforcement shall read "Leases and future CC&R's will include a requirement that residents who own a car and reside in the independent living apartments ("Villas") are required to park their vehicles inside the garages. Violations will be subject to a warning, followed by a fine.

Said "parking enforcement plan" shall be reviewed and approved by the Economic and Community Development Director prior to issuance of a Certificate of Occupancy for both of the independent living apartment buildings of the project. (BUILDING, PLANNING)

AYES:Sloan, Martinez, BroadwayNOES:NoneABSENT:Whitmore, McKenzieABSTAIN:None

NON PUBLIC HEARINGS

9. Informational Items and Presentations - None

10. Reports and Discussion Items from Planning Commissioners

• Pierre Martinez noted that he attended the APA Planning Commission Workshop on April 16th. He thought it was a good workshop. He suggested that we have some informative pages on our website to explain to the public about the planning process.



- Carl Sloan also attended the workshop and thought it was a good workshop. He also suggested having more education for the citizens about the planning process.
- Ken Broadway also attended the workshop and thought it was very beneficial.

11. Reports from City Staff

- Bret Finning announced to the Commission that Jeff Tsumura is leaving the City.
- DeeAnne Gillick let the Commissioners know that she is always available to discuss issues or the process and to just give her a call or send an email.

12. Adjournment

There being no further business brought before the Commission, the meeting was adjourned at 7:23 p.m.

Respectfully submitted,

Terry Stemple Assistant City Clerk

Approved at the regularly scheduled Meeting of , 2016





City of Rocklin Economic and Community Development Department

Planning Commission STAFF REPORT

Stanford Ranch Parcel 56 Time Extension Tentative Parcel Map, DL-2016-0002

May 3, 2016

Proposal/Application Request

This application is a request for approval of a one-year extension of time for the previously approved project:

Stanford Ranch Parcel 56 (DL-2011-01) – A tentative parcel map to allow the subdivision of 9.24 \pm acres into 2 approximately equal lots.

Staff Findings

Staff finds the proposed project, subject to the recommended conditions of approval, consistency with the existing General Plan designation and zoning; and further finds the proposed subdivision to be compatible with existing and anticipated development of surrounding designated properties.

Recommendation

Staff recommends that the Planning Commission approve the following:

RESOLUTION OF THE PLANNING COMMISSION OF THE CITY OF ROCKLIN APPROVING A ONE-YEAR TIME EXTENSION FOR A TENTATIVE PARCEL MAP, DL-2011-01, (PC-2012-04) APPROVING A TENTATIVE PARCEL MAP (<u>Stanford Ranch Parcel 56 / DL-20011-01</u>)

Discussion

The City Council approved the tentative parcel map (DL-20011-01) on February 21, 2011, but the tentative parcel map has not yet been recorded.

The project has benefited from two automatic time extensions granted by the State totaling 3 years, which extended the expiration date to 2016. This is the first application requesting approval for a time extension submitted to the City for this project. The project is eligible for <u>up</u>

Planning Commission Staff Report Stanford Ranch Parcel 56 Tentative Parcel Map Time Extension May 3, 2016 Page 2

to five additional one-year time extensions under the provisions of State Law and the Rocklin Municipal Code.

Owner/Applicant

The property owner and applicant is 1400 Stanford Ranch Properties, LLC.

General Site Information

The proposed project site is generally located on the southeast corner of West Stanford Ranch Road and Sunset Blvd. The Assessor's Parcel Number is 017-081-025.



Location Map

Environmental

A Mitigated Negative Declaration of Environmental Impacts was previously approved by the Rocklin Planning Commission through Resolution No. 2012-03; the requested time extension does not result in any environmental impacts beyond those that were previously identified.

Attachments

Attachment A – Planning Commission Resolution 2012-04 approved February 21, 2011.

Prepared by Travis Jacobs, Assistant Planner

P:\PUBLIC PLANNING FILES__ PROJECT FILES\Stanford Ranch Parcel 56 Time Extension\Meeting Packets\Stanford Ranch Parcel 56.doc

Packet Pa

RESOLUTION NO. PC-2012-04

RESOLUTION OF THE PLANNING COMMISSION OF THE CITY OF ROCKLIN APPROVING A TENTATIVE PARCEL MAP (Stanford Ranch Parcel 56 / DL-2011-01)

The Planning Commission of the City of Rocklin does resolve as follows:

<u>Section 1</u>. The Planning Commission of the City of Rocklin finds and determines that:

A. Tentative Parcel Map (<u>DL-2011-01</u>) allows the subdivision a 9.24-acre parcel into two approximately equal parcels.

B. A Notice of Exemption has been approved for this project via Planning Commission Resolution PC-2012-03.

C. The Planning Commission has considered the effect of the approval of this subdivision on the housing needs of the region, and has balanced those needs against the public service needs of its residents and available fiscal and environmental resources.

D. The proposed subdivision, together with the provisions for its design and improvement, is consistent with the zoning classification on the property.

E. The proposed subdivision, together with the provisions for its design and improvement, is consistent with the objectives, policies, general land uses and programs in the City of Rocklin's General Plan.

F. The site is physically suitable for the proposed type and density of development.

G. The design of the subdivision and the proposed improvements are not likely to cause substantial environmental damage, nor will they substantially and avoidably injure fish or wildlife or their habitat.

H. The design of the subdivision and type of improvements will not cause serious public health problems.

I. The design of the subdivision and type of improvements will not conflict with easements acquired by the public at large for access through or use of the property within the proposed subdivision.

J. The design of the subdivision provides, to the extent feasible, for future passive or natural heating and cooling opportunities.

Section 2. The Stanford Ranch Parcel 56 tentative parcel map (<u>DL-2011-01</u>) as depicted in Exhibit A, attached hereto and by this reference incorporated herein, is hereby recommended for approval, subject to the conditions listed below. The approved Exhibit A shall govern the design and construction of the project. Any condition directly addressing an element incorporated into Exhibit A shall be controlling and shall modify Exhibit A. All other plans, specifications, details, and information contained within Exhibit A shall be specifically applicable to the project and shall be construed as if directly stated within the conditions for approval. Unless otherwise expressly stated, the applicant / developer shall be solely responsible for satisfying each condition, and each of these conditions must be satisfied prior to or concurrently with the submittal of the final map with the City Engineer. The agency and / or City department(s) responsible for ensuring implementation of each condition is indicated in parenthesis with each condition.

A. Notice to Applicant of Fees & Exaction Appeal Period

The conditions of project approval set forth herein include certain fees, dedication requirements, reservation requirements, and other exactions. Pursuant to Government Code §66020(d), these conditions constitute written notice of the amount of such fees, and a description of the dedications, reservations, and other exactions.

The applicant is hereby notified that the 90-day protest period, commencing from the date of approval of the project, has begun. If the applicant fails to file a protest regarding any of the fees, dedication requirements, reservation requirements or other exaction contained in this notice, complying with all the requirements of Government Code §66020, the applicant will be legally barred from later challenging such exactions.

B. Conditions

- 1. <u>Reciprocal Easements</u>
 - a. Prior to or concurrently with the recordation of the final map easements for reciprocal parking, access and trash enclosure usage shall be recorded over each of the parcels in the subdivision. (CITY ATTORNEY, ENGINEERING)

Page 2 of Reso No. PC-2012-04 b. Prior to or concurrently with the recordation of the final map a reciprocal access easement shall be recorded to benefit Stanford Ranch Parcel 57 (APN 017-081-026). (CITY ATTORNEY, ENGINEERING)

2. Validity

a. This tentative parcel map shall expire two years from the date of approval unless prior to that date a final map has been recorded or a time extension has been granted. (PLANNING)

PASSED AND ADOPTED at a regular meeting of the Planning Commission of the City of Rocklin held on the 21st day of February, 2011, by the following vote:

- AYES: Commissioners McKenzie, Martinez, Menth, Shirhall and Coleman
- NOES: None
- ABSENT: None
- ABSTAIN: None

Chairman

ATTEST:

Secretary

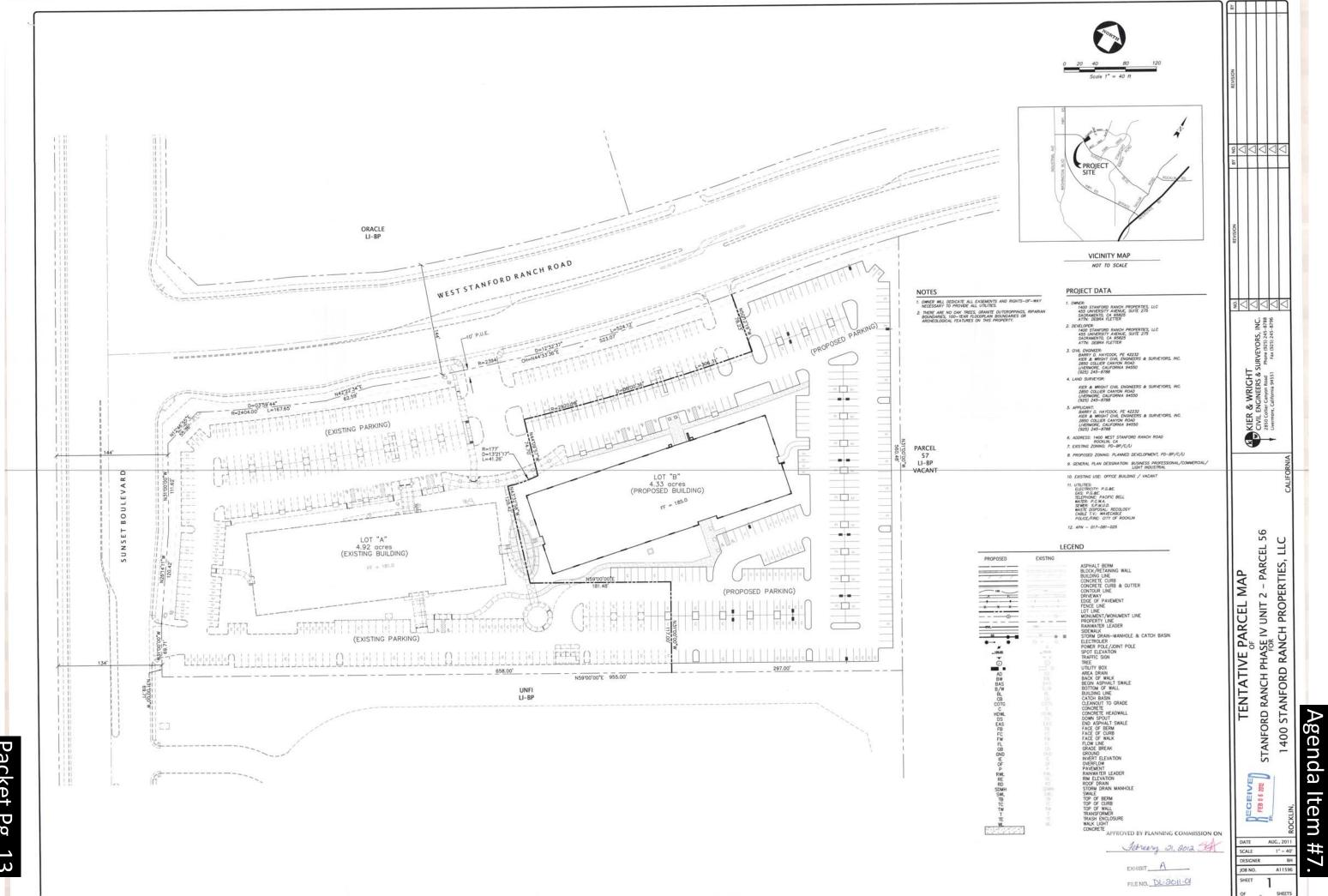
P:\PERMANENT PLANNING FILES\RESOLUTIONS\2012\PC\Stanford Ranch Parcel 56 Reso 2-21-12.doc

Page 3 of Reso No. PC-2012-04

EXHIBIT A

Available at the Community Development Department, Planning Division

Page 1 of Exhibit A To Reso No. PC-2011-04



Packet Pg. 13

RESOLUTION NO. PC-

RESOLUTION OF THE PLANNING COMMISSION OF THE CITY OF ROCKLIN APPROVING A ONE-YEAR TIME EXTENSION OF A TENTATIVE PARCEL MAP (Stanford Ranch Parcel 56 Time Extension / DL2016-0002)

The Planning Commission of the City of Rocklin does resolve as follows:

<u>Section 1</u>. The Planning Commission of the City of Rocklin finds and determines that:

A. Tentative Parcel Map (<u>DL-2011-01</u>) allows the subdivision of 9.24<u>+</u> acres into 2 equal sized lots.

B. A Mitigated Negative Declaration of environmental impacts prepared for this project has been approved via Planning Commission Resolution No. 2012-03.

C. The Planning Commission has considered the effect of the approval of this subdivision on the housing needs of the region, and has balanced those needs against the public service needs of its residents and available fiscal and environmental resources.

D. The proposed subdivision, together with the provisions for its design and improvement, is consistent with the zoning classification on the property.

E. The proposed subdivision, together with the provisions for its design and improvement, is consistent with the objectives, policies, general land uses and programs in the City of Rocklin's General Plan.

F. The site is physically suitable for the proposed type and density of development.

G. The design of the subdivision and the proposed improvements are not likely to cause substantial environmental damage, nor will they substantially and avoidably injure fish or wildlife or their habitat.

H. The design of the subdivision and type of improvements will not cause serious public health problems.

I. The design of the subdivision and type of improvements will not conflict with easements acquired by the public at large for access through or use of the property within the proposed subdivision.

J. The design of the subdivision provides, to the extent feasible, for future passive or natural heating and cooling opportunities.

<u>Section 2</u>. The one-year extension of time for the Stanford Ranch Parcel 56 tentative parcel map (<u>DL2016-0002</u>) as depicted in Exhibit A, attached hereto and by this reference incorporated herein, is hereby approved, subject to the terms and conditions in the previous approval. The approved Exhibit A shall govern the design and construction of the project. Any condition directly addressing an element incorporated into Exhibit A shall be controlling and shall modify Exhibit A. All other plans, specifications, details, and information contained within Exhibit A shall be specifically applicable to the project and shall be construed as if directly stated within the conditions for approval. Unless otherwise expressly stated, the applicant / developer shall be solely responsible for satisfying each condition, and each of these conditions must be satisfied prior to or concurrently with the submittal of the final map with the City Engineer. The agency and / or City department(s) responsible for ensuring implementation of each condition is indicated in parenthesis with each condition.

A. Notice to Applicant of Fees & Exaction Appeal Period

The conditions of project approval set forth herein include certain fees, dedication requirements, reservation requirements, and other exactions. Pursuant to Government Code §66020(d), these conditions constitute written notice of the amount of such fees, and a description of the dedications, reservations, and other exactions.

The applicant is hereby notified that the 90-day protest period, commencing from the date of approval of the project, has begun. If the applicant fails to file a protest regarding any of the fees, dedication requirements, reservation requirements or other exaction contained in this notice, complying with all the requirements of Government Code §66020, the applicant will be legally barred from later challenging such exactions.

B. Conditions

1. <u>Reciprocal Easements</u>

- a. Prior to or concurrently with the recordation of the final map easements for reciprocal parking, access and trash enclosure usage shall be recorded over each of the parcels in the subdivision. (CITY ATTORNEY, ENGINEERING)
- b. Prior to or concurrently with the recordation of the final map a reciprocal access easement shall be recorded to benefit Stanford Ranch Parcel 57 (APN 017-081-026). (CITY ATTORNEY, ENGINEERING)

2. Validity

a. This tentative parcel map shall expire one year from the date of approval unless prior to that date all final maps have been recorded or an additional time extension has been granted. (PLANNING)

PASSED AND ADOPTED this 3rd day of May, 2016, by the following roll call vote:

- AYES: Commissioners:
- NOES: Commissioners:
- ABSENT: Commissioners:
- ABSTAIN: Commissioners:

Gregg McKenzie, Chairman

ATTEST:

Secretary

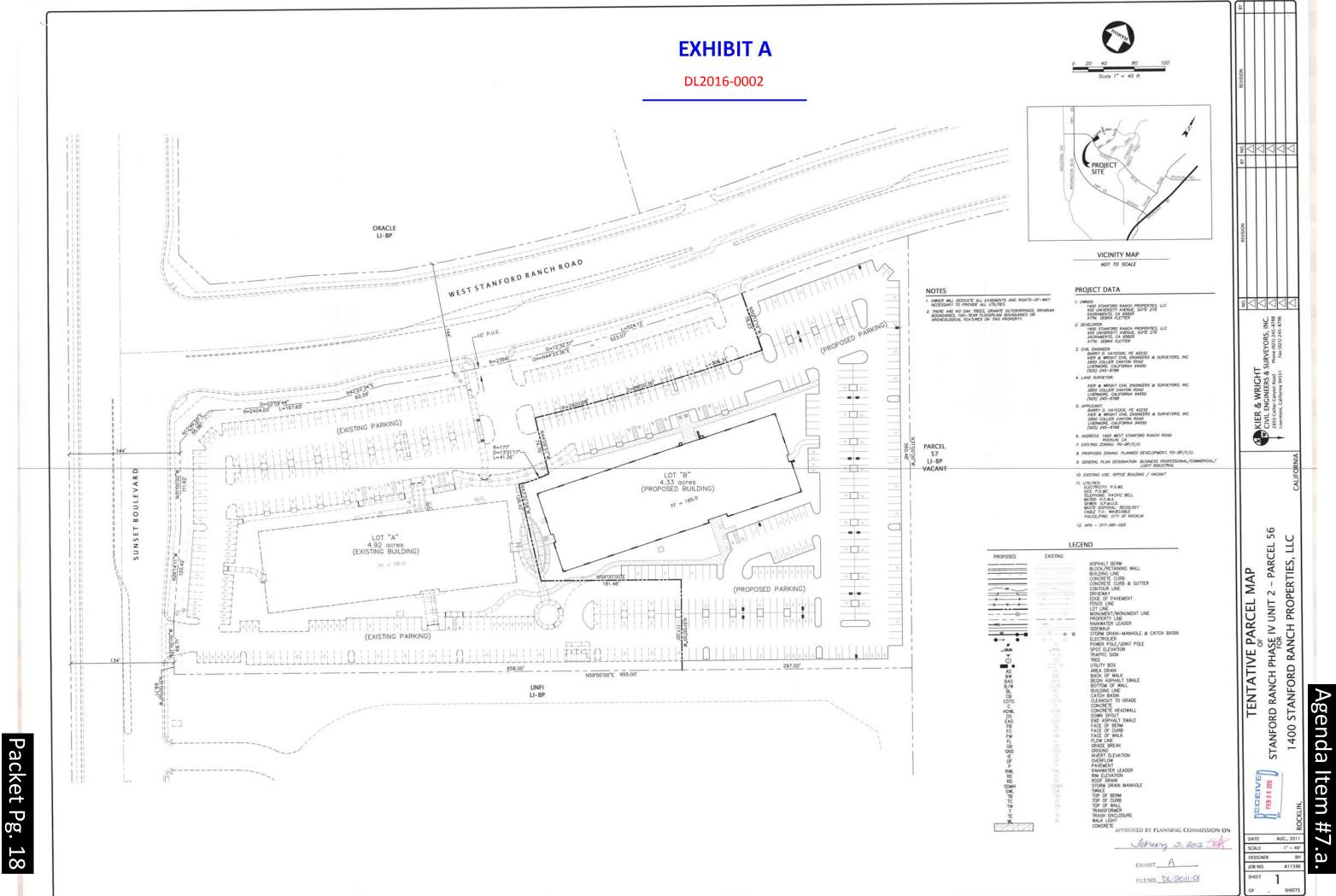
P:\PUBLIC PLANNING FILES__ PROJECT FILES\Stanford Ranch Parcel 56 Time Extension\Meeting Packets\Stanford Ranch Parcel 56 Resolution.docx

EXHIBIT A

Available at the Economic and Community Development Department, Planning Division

Page 1 of Exhibit A to Reso. No.





7. \ 2011 \ A11506 \ purpues \ A11506 - TM item: 10/28/2011 1



CITY OF ROCKLIN

MEMORANDUM

DATE:	May 3, 2016
TO:	Chairman and Planning Commissioners
FROM:	Dara Dungworth, Associate Planner Bret Finning, Interim Planning Services Manager Marc Mondell, Economic & Community Development Director
RE:	Sunset West Lot 2A Apartments - Substantial Compliance Request

The Sunset West Lot 2A Apartments Project (DR-2005-30) was approved by the City Council in 2006 and a time extension was approved in 2008 (DR-2005-30A and Resolution 2008-160).

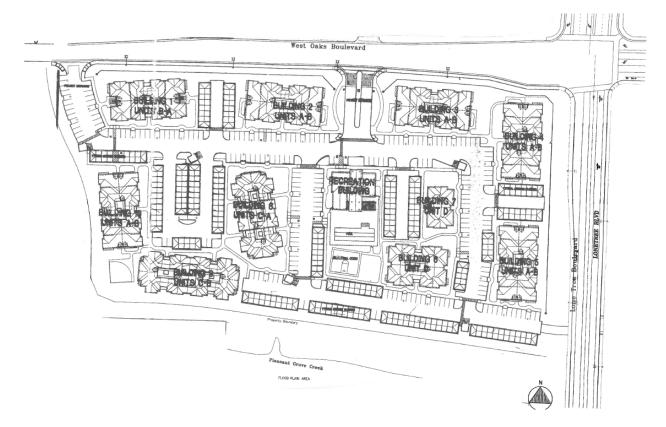
On April 1, 2014, the Planning Commission considered a request for approval of a revision to the project as being in substantial compliance with the original Design Review for the project. The Commission approved the removal of stone from the exterior elevations of all structures (including signage) in the project. The Commission also directed the applicant to return before Commission to obtain final approval of paint colors. The applicant has returned as requested to seek approval for the project paint colors.

The site is located at the southwest corner of Lonetree Boulevard and West Oaks Boulevard. It is surrounded by open space on two sides.



Vicinity Map

Planning Commission Substantial Compliance Sunset West Lot 2A Apartments May 3, 2016 Page 2



Site Plan

<u>Action</u> – Through consensus give specific direction to staff and the applicant regarding this request.

Attachments

- 1 -- Proposed Color and Material Board and three elevation sheets to illustrate the proposed paint palette provided by the applicant
- 2 -- 2014 Approved Substantial Compliance Request Exhibit
- 3 -- 2006 Original Approved Elevations

P:\PUBLIC PLANNING FILES__ PROJECT FILES\Sunset West Lot 2A Apts - Paint Sub Comp\Meeting Packets\01 Sunset West Lot 2A - Paint Sub Comp Memo - PC 5-3-16.doc







ROOF: Composite or Concrete Tile: American Heritage Eagle Cascade Blend SHP 8706 or similar




1 - MAIN BODY: Sherwin Williams Heron Plume SW 6070 or similar Flat, textured finish

3 - TOWERS Option 2: Sherwin Williams Silverplate SW 7649 or similar, Flat, smooth finish


COLOR BOARD



4 - TRIM: Sherwin Williams Mink SW 6004 or similar, Flat, smooth finish



2-TOWERS Option 1: Sherwin Williams Accessible Beige SW 7036 or similar, Flat, smooth finish



5 - METAL: Sherwin Williams Peppercorn SW 7674 or similar, Semi-gloss



JRS ROCKLIN PARTNERS, L.L.C.

02.12.2016



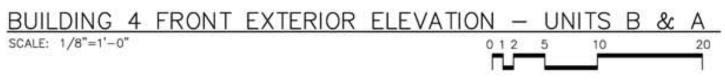
UNIT B



UNIT A



UNIT B









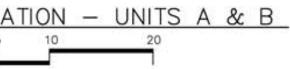


UNIT B

BUILDINGS 2, 6, 10, 12 & 14 FRONT EXTERIOR ELEVATION - UNITS A & B 012 5



UNIT A













UNIT D BUILDING 9 FRONT EXTERIOR ELEVATION - UNITS D SCALE: 1/8"=1'-0"





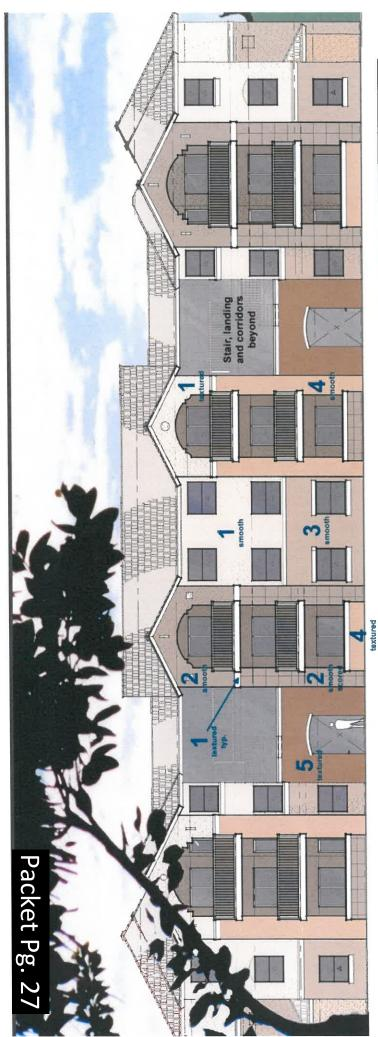



12.05.2013




CLUB HOUSE


Sunset West






Composite or Concrete Tile: American Heritage Eagle Cascade Blend HP 8706 or similar ROOF:






UPPER BASE, TRIM: R:229, G:223, B:216 C:9, M:9, Y:12, K:0 Frazee CW049W, LRV 68 or similar, Smooth & textured finish





2-TOWERS & BALCONIES: R:177, G:157, B:139 C:32, M:35, Y:44, K:1 Frazee 521; LRV 26 or similar, Smooth finish



West Sunset

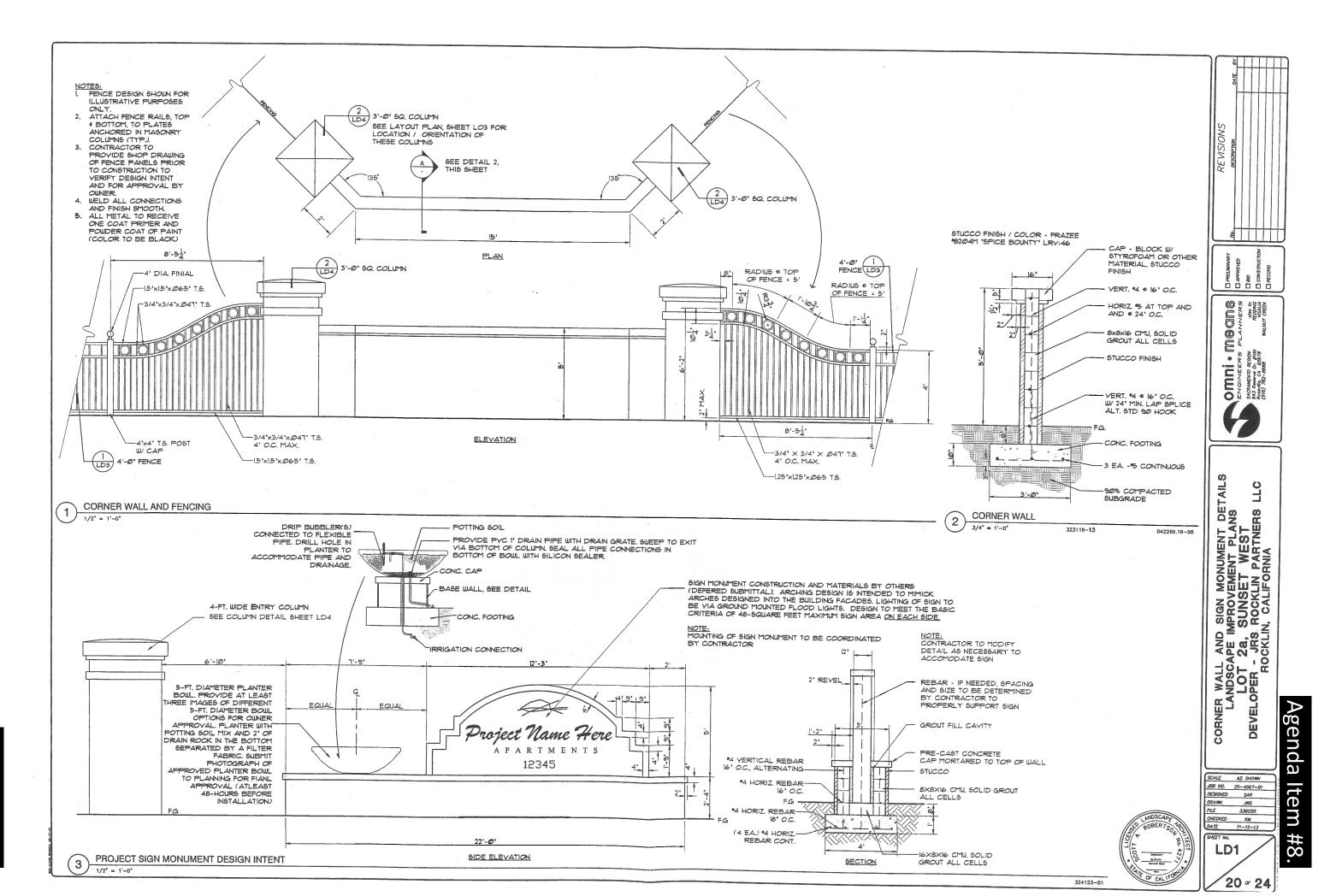
A+A Group Architects

12.05.2013

U U

Agenda Item #8.

NEW COLOR BOARD



Packet Pg. 28





SCALE: 1/8"=1'-0"

Packet Pg. 30

012 5 10 2ϕ

Group Architects 5 Q 2 + 0 Sunse

2.05

FINISH MATERIAL @ UNIT D

1 8005

PAINT OVER STUCCO $\langle \hat{n} \rangle$ MAN BUILDING MASS

PANT OVER STUCCO

SCORED BASE

ACCENT BUILDING $\langle \mathfrak{I} \rangle$

() STORE

1 8004

۲

 $\langle \bullet \rangle$

 \odot

A

A

COMPOSITE OR CONCRETE TILE: APERICAN HERITAGE EAGLE CASCACE BLEND HP 8786

SEMI-SHOOTH FINISH STUCCO FRAZEE * 8204M SPICE BOUNTY LRV - 46

Semi-Rough FN3H Stucco Prazee + 11444 September Leaf LRV - 58 CORONADO ITALIAN VILLA STONE COLOR PORTABELLA

FINISH MATERIAL @ UNIT D

COMPOSITE OR CONCRETE TILE: AMERICAN VERITAGE EAGLE CASCADE BLEND Nº 8126

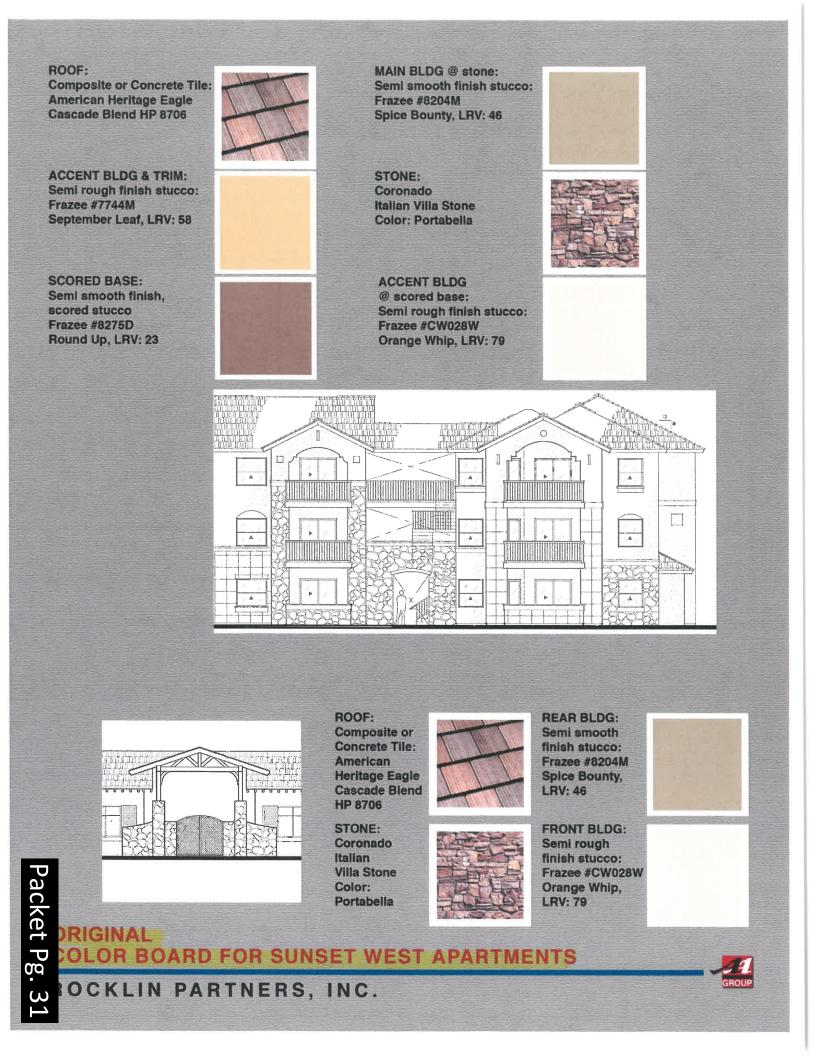
ACCENT BUILDING MASS SEMI-SHOOTH FINISH STUCCO PRAZEE "ASSAM SPICE BOUNTY LRV - 46 ACCENT BULDING MASH: SEM-ROUGH FINSH STUCCO ROATE * CORRSU ORANGE UHR# LRV - 19

SET - SHOOTH FINSH STUCCO RRATE * 8/TBD ROIND UP LRV - 23

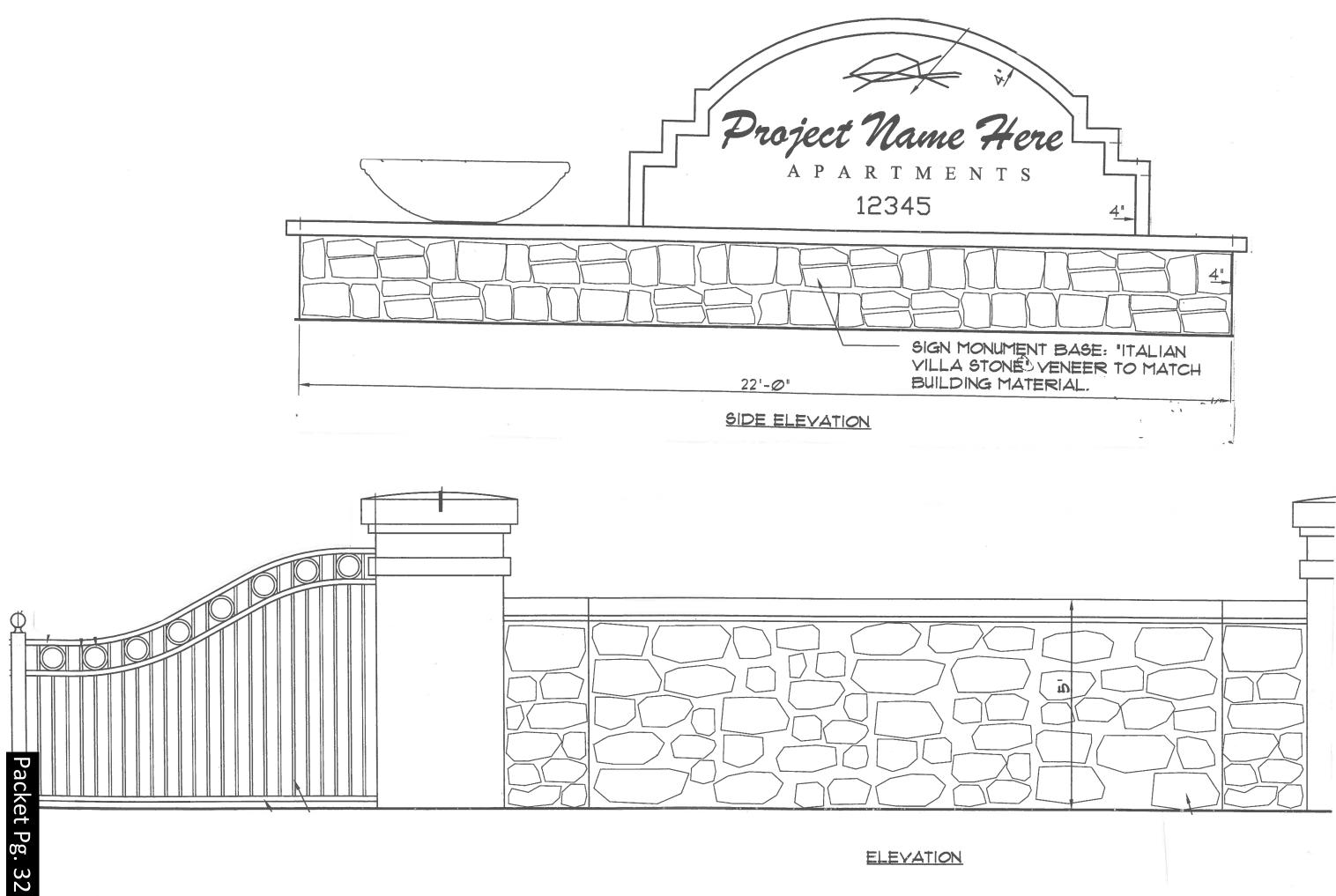
CLUB HOUSE

L.L.C.

Agenda Item #8.







ELEVATION

Agenda Item #8.